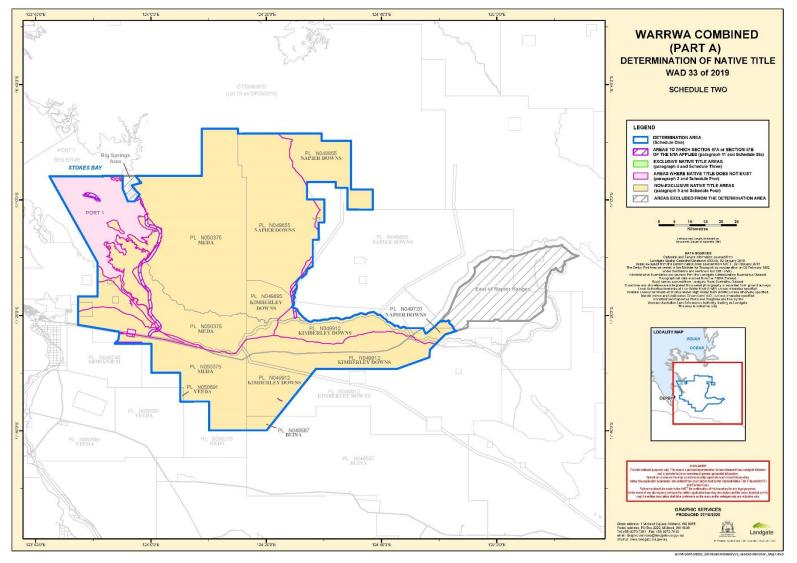
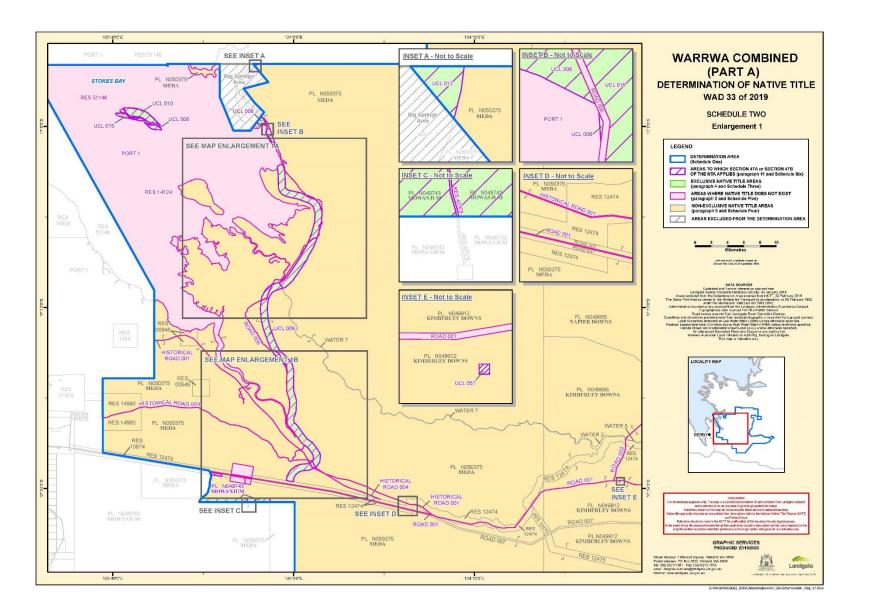
- 12 -

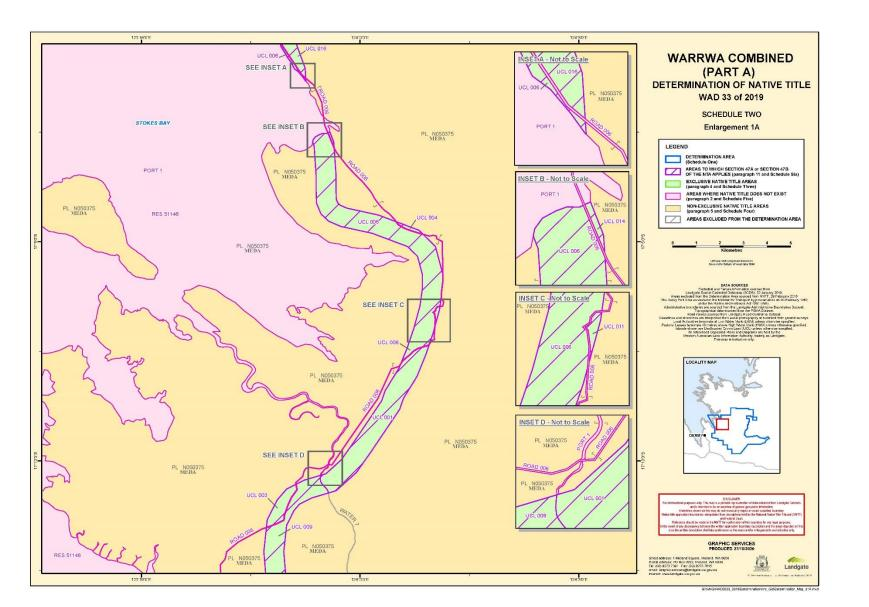
SCHEDULE TWO

MAPS OF THE DETERMINATION AREA



123°40'0'E 124-200 E 124°40'0'E 125 COE 124'0'0'E Alt's WARRWA COMBINED (PART A) DETERMINATION OF NATIVE TITLE WAD 33 of 2019 SCHEDULE TWO LEGEND DETERMINATION AREA (Schedule One) AREAS TO WHICH SECTION 47A or SECTION 47B OF THE NTA APPLIES (paragraph 11 and Schedule 1 PL N049855 NAPIER DOWNS EXCLUSIVE NATIVE TITLE AREAS (paragraph 4 and Schedule Three) AREAS WHERE NATIVE TITLE DOES NOT EXIST (paragraph 2 and Schedule Five) PL N049855 NAPIER DOWNS CAD SEE MAP ENLARGE NON-EXCLUSIVE NATIVE TITLE AREAS (paragraph 5 and Schedule Four) STOKES BA AREAS EXCLUDED FROM THE DET ROAD 002 SEE MAP ENLARGEMENT 2 Unitude and Lon PL N050375 MEDA PL N049695 KIMBERLEY DOWNS PL N049720 PIER DOW PL N050378 MEDA PL N049912 KIMBERLEY DOV LOCALITY MAP PL N049912 KIMBERLEY DOWNS KIMBERLE DOWNS PL_N050691 VEEDA PL_N050375 SEE INSET L N0495 BLINA INSET A - Not to Scale PL N049912 KIMBERLEY DOWNS RES 41420 GRAPHIC SERVICES PRODUCED 27/10/2020 Landgate Postal address: PO Tel (08) 9273 7391 141 Horadia G Isana 377 124'0'0'E 124"20'0'E 124%00°E 125°0'0'E 123'40 0'E





Prepared in the Western Australia District Registry, Federal Court of Australia Peter Durack Commonwealth Law Courts Building, Level 6, 1 Victoria Avenue, Telephone 08 9268 7100

- 15 -

124'00'E 123'55'0"E WARRWA COMBINED (PART A) DETERMINATION OF NATIVE TITLE WAD 33 of 2019 PL N050375 MEDA PL N050375 MEDA SCHEDULE TWO Enlargement 1B LEGEND DETERMINATION AREA (\$chedule One) AREAS TO WHICH SECTION 47A or SECTION 47B OF THE NTA APPLIES (paragraph 11 and Schedule Six) RES 00949 EXCLUSIVE NATIVE TITLE AREAS (paragraph 4 and Schedule Three) AREAS WHERE NATIVE TITLE DOES NOT EXIST (paragraph 2 and Schedule Five) NON-EXCLUSIVE NATIVE TITLE AREAS (paragraph 5 and Schedule Four) PL N050375 MEDA AREAS EXCLUDED FROM THE DETERMINATION AREA INSET A - Not to Scale PL N050375 MEDA PL N050375 MEDA PL N050375 MEDA RES 12474 Lafitude and Longitude based on Gescentric Detun of Australia (199 L 069 PL N050375 MEDA INSET B - Not to Scale LOCALITY MAP RES 41506 PL N050375 MEDA RES 2474 RES 40778 RES 1247 RICAL ROA RES 41506 SEE INSET A UCL 005 L N05031 MEDA

> PL N050375 MEDA

> > GRAPHIC SERVICES PRODUCED 27/10/2020

> > > 11

Landgate

10

RES 12474

RES 12474

124'00'E

RES 41506

CAD O

RES 41506

PL N050375 MEDA SEE INSET B

RES 12474

123'55'0"E

